

### Lewes District Council

## Planning Applications Committee 17 April 2024

<sup>\*</sup>Last updated on 16 April 2024.

# Lewes Planning Applications Committee List of Applications

- 1. LW/23/0304 -Beach Road & Transit Road, Newhaven
- 2. LW/23/0750 Lewes Road, Newhaven

#### LW/23/0304

Land between Beach Road and Transit Road,
Newhaven

126 new homes, commercial and parking on the ground floor and associated infrastructure


#### Aerial View of Site.



































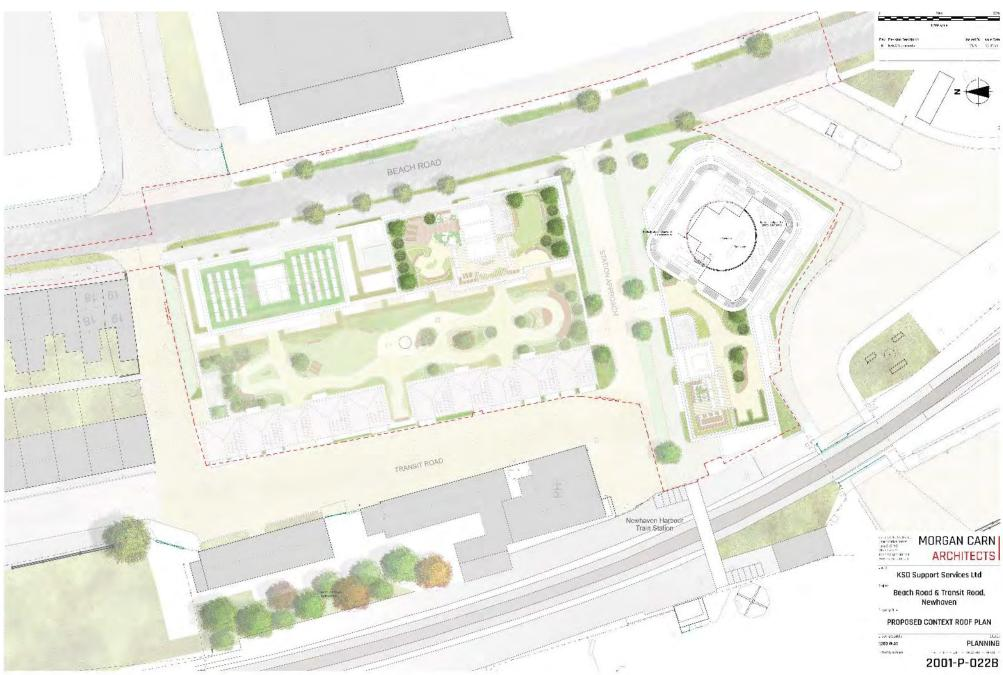








Site Plan



#### Ground Floor Plan Showing Parking, Duplex Units and Commercial Space



#### Site Plan for Previously Approved LW/17/0205



Typical Layouts for Upper Floor Flats



#### **Transit Road Frontage**

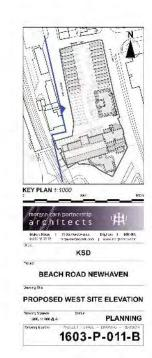


#### Transit Road Frontage – LW/17/0205





PROPOSED WEST SITE ELEVATION (TRANSIT ROAD) 1:200



#### **Beach Road Frontage**



MORGAN CARN
NORGAN CARN
NORGAN CARN
ARCHITECTS

State

KSD Support Services Ltd

Beach Road & Transit Road,
Newhoven

CONTEXTUAL EAST ELEVATION BEACH ROAD

STATE OF THE STA

2001-P-091

East Context Elevation - Beach Road scale 1:000

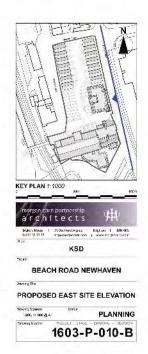
151 SS 11 SS 1 STATE STA

#### Beach Road Frontage – LW/17/0205



PROPOSED EAST SITE ELEVATION (BEACH ROAD) 1:200





#### **Tower Elevations**







#### 

(2, DOF) GREEN AND ADDITIONABLE FLANT BY CLOSURE

KSD Support Services Ltd.

Deach Road & Transit Road,
Newhoven

PROPOSED MARKER BUILDING

PROPOSED MARKER BUILDING ELEVATION (Block A & B)

#### View South from Station Approach



#### Tower Elevations - LW/17/0205





PROPOSED NORTH SITE ELEVATION (TRANSIT ROAD) 1:200



PROPOSED SOUTH SITE ELEVATION 1:200



#### View North from Station Approach



Model Showing View from Approach to harbour (includes approved Marina development)



Visualisation Looking South Over Development



Visualisation Showing Beach Road and New Station Approach



Visualisation Showing View Into New Station Approach Showing Commercial Unit



#### Visualisation of Transit Road Street Scene



#### Overshadowing Impact Diagram (existing conditions)

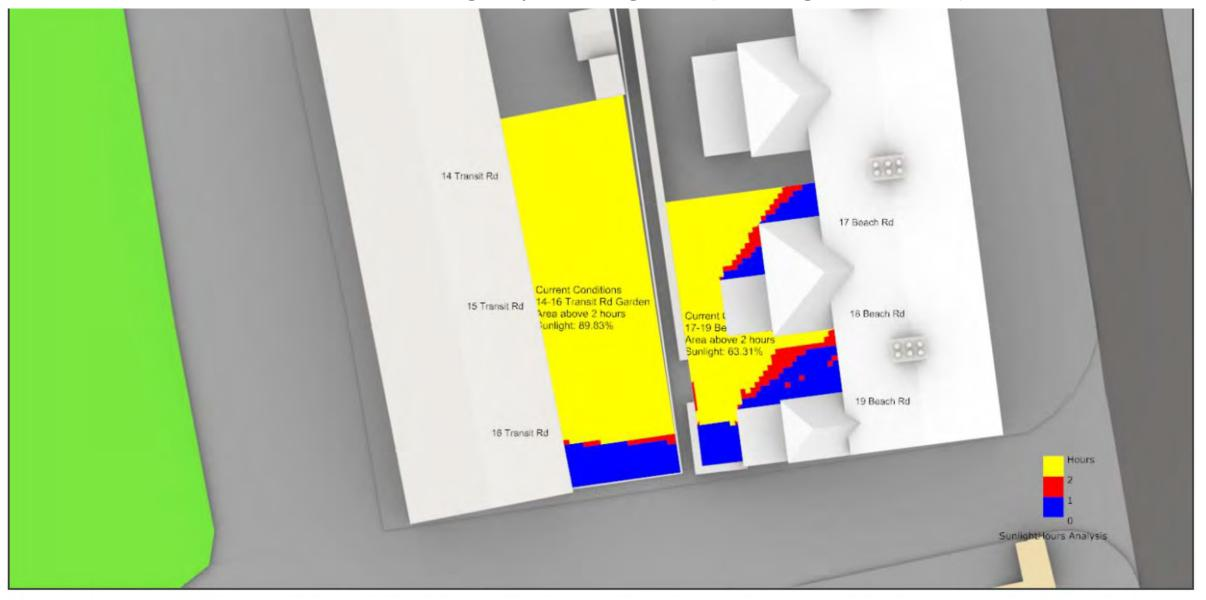


Figure 9 - Detailed shadow range analysis from 07:00 to 17:00 on 21<sup>st</sup> of March for the assessed surrounding gardens. Area of garden receiving more than 2 hours of direct sunlight highlighted with yellow - Existing conditions.

#### Overshadowing Impact Diagram (following development)

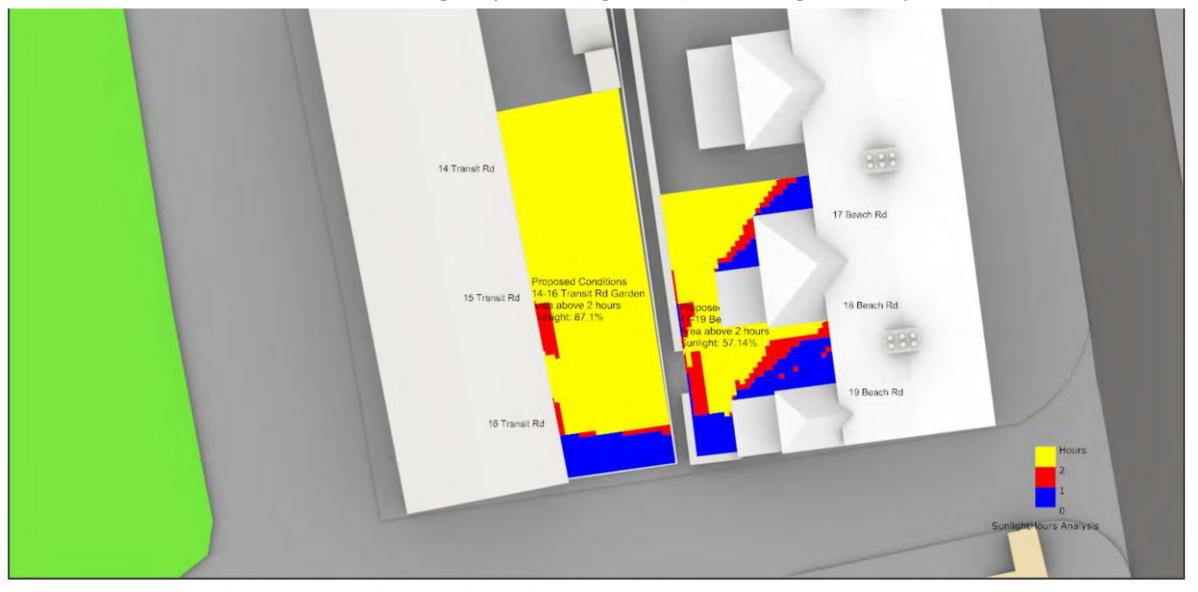


Figure 10 - Detailed shadow range analysis from 07:00 to 17:00 on 21<sup>st</sup> of March for the assessed surrounding gardens. Area of garden receiving more than 2 hours of direct sunlight highlighted with yellow - Proposed Development.

Visualisation of Development Approved at Newhaven Marina



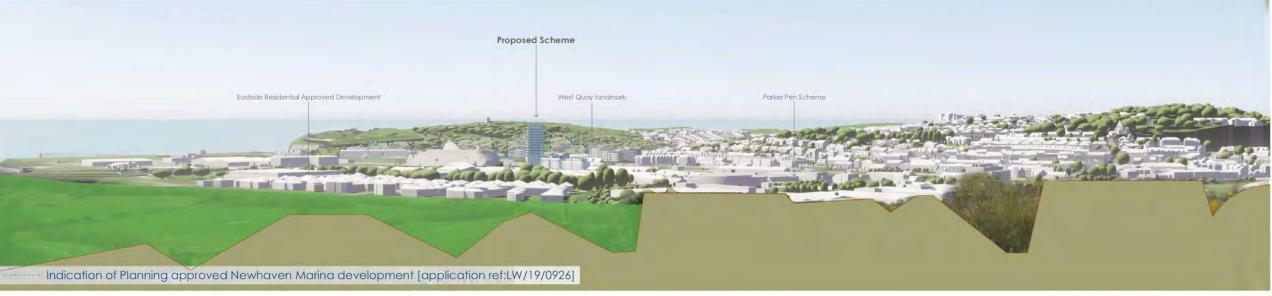
Visualisation of Development Approved at Newhaven Marina.



#### Modelled View from Denton Hill



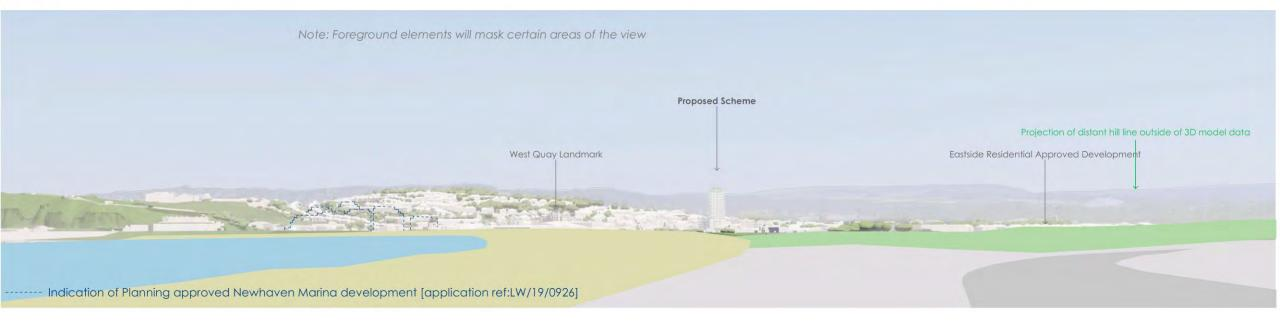
Existing view



#### Modelled View from Bishopstone



Existing view



#### Modelled View from A259 to the East



Existing view



#### Modelled View from East



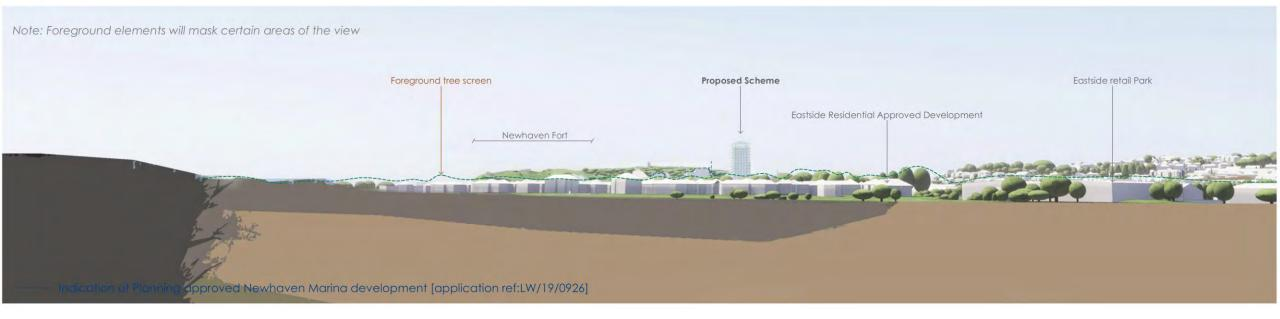
Existing view



#### Modelled View Across Ouse Estuary Nature Reserve



Existing view



#### Modelled View Across Tide Mills



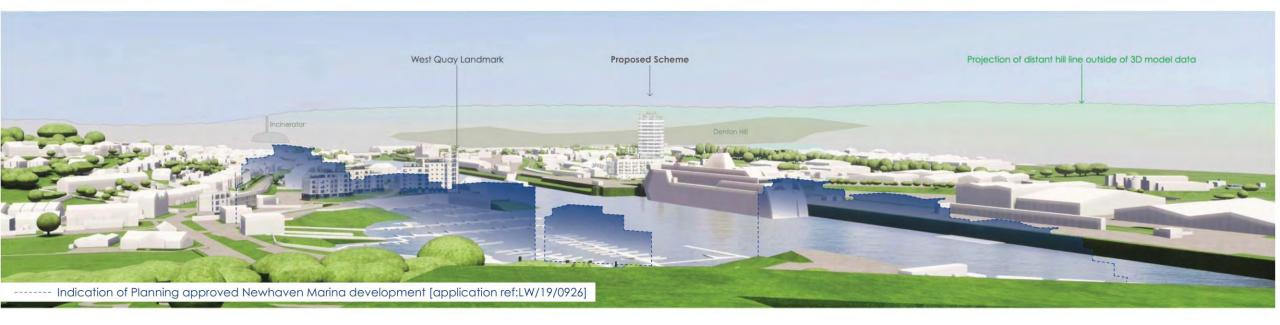
Existing view



#### Modelled View from Newhaven Fort



Existing view



### Modelled View from Swing Bridge



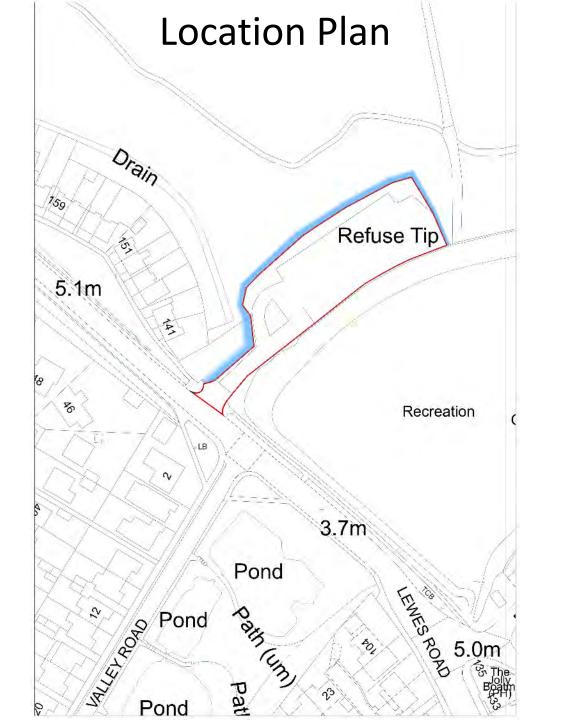
Existing view



### LW/23/0750

Change of use to a food waste collection and transfer site (no public access), this includes creation of 16 parking spaces for electric vehicles and chargers on existing hard standing, location of two mobile compactors, and creation of a fix vehicular ramp to enable tipping into waste compactors, replacement of the boundary fence, creation of a footpath to the southern side of the entrance road and additional soft landscaping

Former Newhaven Household Waste Recycling Site, Lewes Road, Newhaven



### Aerial View Of Site



## Birds Eye View Towards Site from south west




Birds Eye View Towards Site from east




# Birds Eye View Towards Site from south



Site Access Viewed from Valley Road Mini Roundabout



Site Access Showing Lewes Road Dwellings and Car Park




### View Towards Site Across Recreation Ground



# View Towards Site from Egrets Way



### View Towards Rear of Site from east



### Rear of Site Showing Emergency Access



## From Towards Site from Footpath to north



### View Towards Site from Raised Ground to north



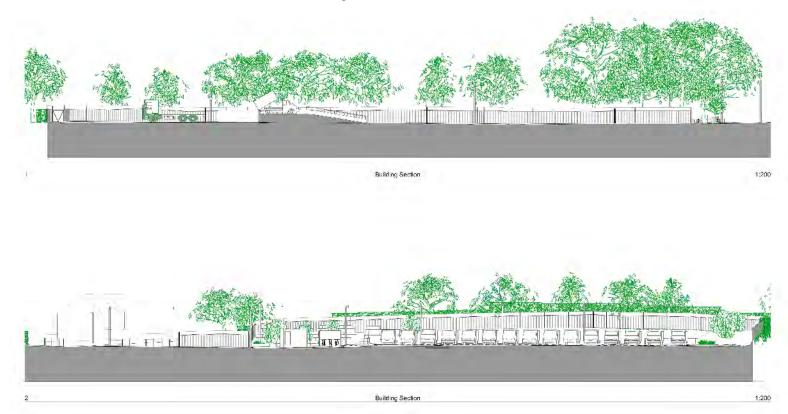
# View Towards Site from Valley Ponds



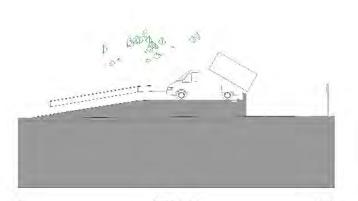
# Proposed Site Layout



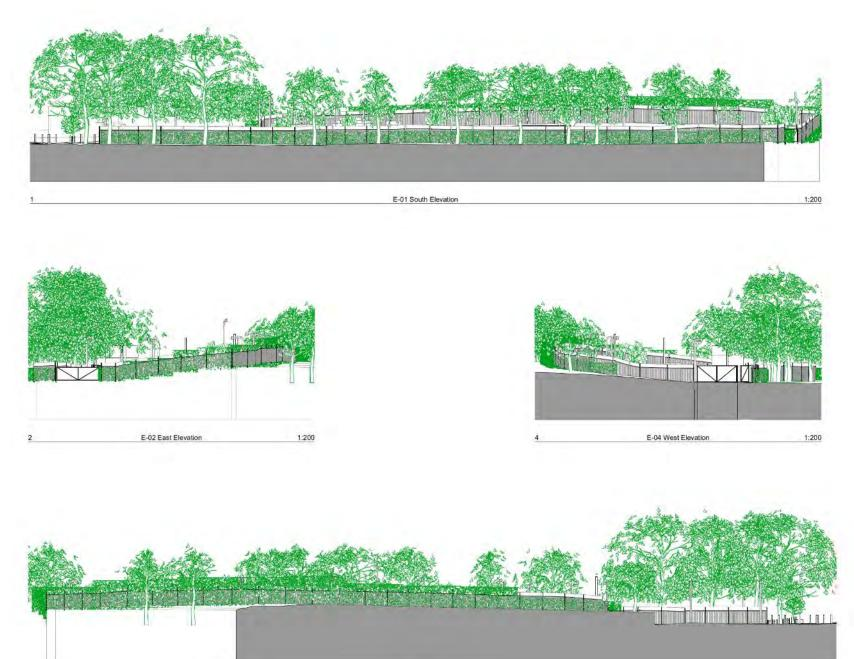
## **Proposed Sections**







### **Proposed Sections Including Fencing**



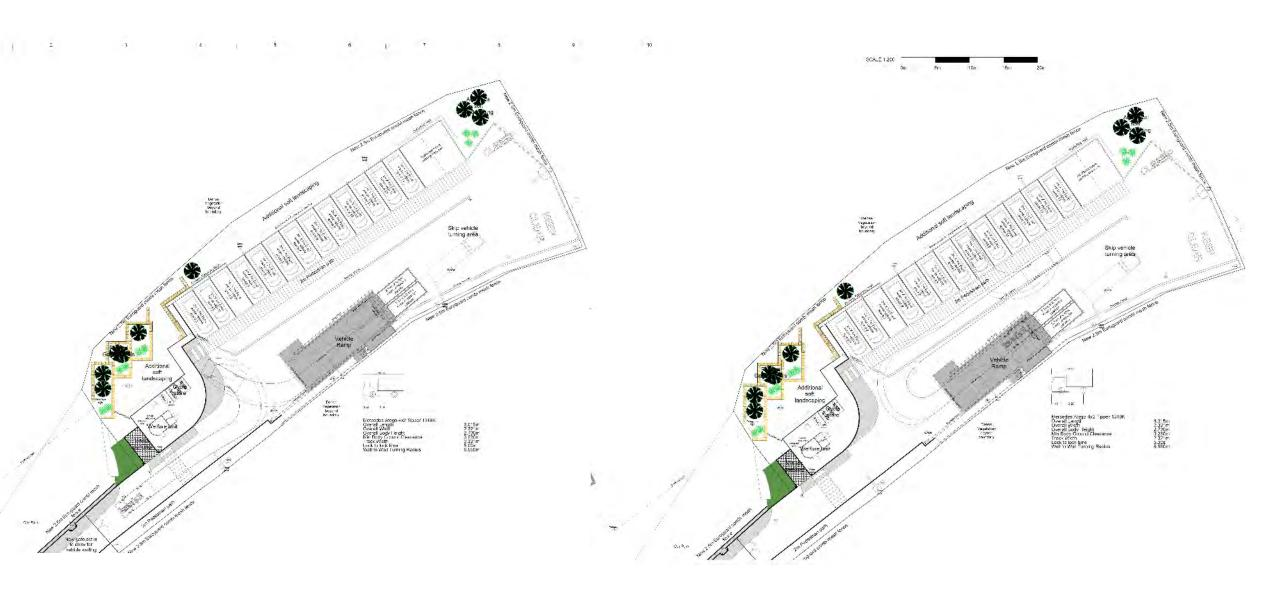
## **Example of Proposed Fencing**



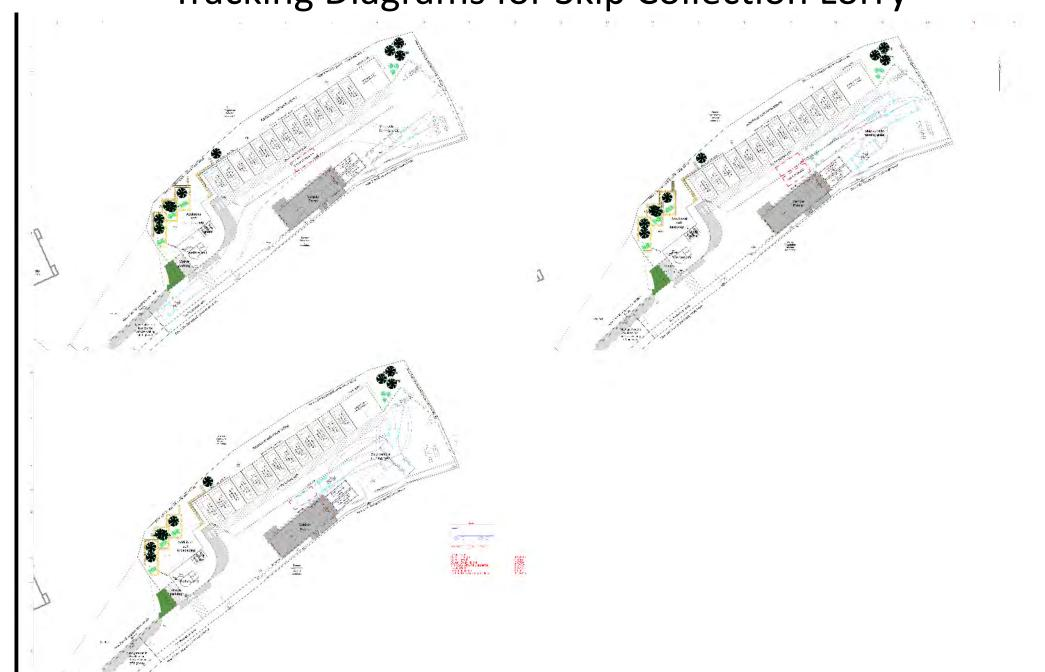
### Section Drawing of Proposed Ramp



# Tracking Diagrams for Waste Collection Vans



# Tracking Diagrams for Skip Collection Lorry



### **External Lighting Isolines**

